US-401 BYP (Pamalee Drive) Improvements

From NC 24/NC 87 (Bragg Boulevard) to NC 210 (Murchison Road)

Local ID: H192435

Purpose: Congestion

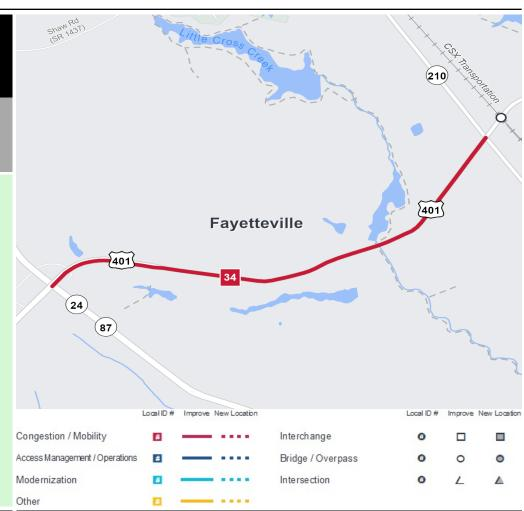
Improvement: Improve Existing

Identified Need

US 401 Byp (Pamalee Drive) is projected to be over capacity by 2045. Improvements are needed to accommodate projected traffic volumes such that a minimum LOS D can be achieved.

Recommendation

Upgrade existing multi-lane facility with continuous center left turn lane to add raised center median with access management improvements. Include bicycle and pedestrian accommodations and bus pullouts.



Proposal At A Glance			
Highway Class	Congestion & Mobility		
Facility Type	Boulevard		
Typical Section	04 J		
Section Options	-		
Length (miles)	2.30		
Existing ROW (feet)	50-100		
Safety Risk Score	67-100		

Proposal Data:	2018 Base Year	2045 Futi	ure Year
Improved Route	Existing	Without Proposal	With Proposal
Facility Type	Major Thoroughfare Multi-lane	Major Thoroughfare Multi-lane	Boulevard
Travel Lanes	4	4	4
Volume (vpd)	25500-34500	21100-31700	21300-32600
Capacity (vpd)	29000	29000	38100-40700

Capacity Data:	<u>Year</u>
Facility will be Approaching Capacity (>80%)	-
Facility will be Over Capacity (>=100%)	-



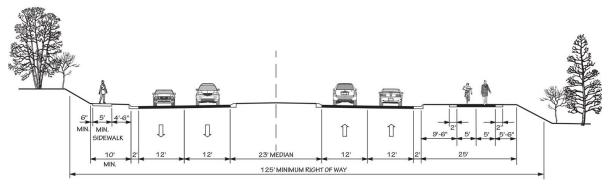
Project Sheets 08/25/2023

Typical Section Options:

None

TYPICAL SECTION No. 4J

4 LANE DIVIDED (23' RAISED MEDIAN) WITH CURB & GUTTER, SIDEWALKS AND SIDEPATH



POSTED SPEED 35-45 MPH

Project History/Linkage to Other Plans

Project history and Linkage to Other Plans
The proposed project is consistent with local and regional development goals and plans. It is also part of NCDOT Spot 6.0

CTP Goal Analysis

Vision, Goals, & Objectives

The purpose of this project is to reduce congestion, reduce travel time, and improve safety along this facility. The Cumberland County / FAMPO CTP Goals include focusing on growth around established municipalities, infrastructure, and strategic nodes while encouraging safe, multi-modal transportation options with adequate connectivity. Additionally Cumberland County / FAMPO CTP goals strive to protect, preserve, and enhance environmental features and open space opportunities in conjunction with recognizing the strategic importance of military installations within and adjacent to the community and promoting economic development growth through transportation and planning means.

Goals & Objectives Survey

H192433 project received no comments during the survey period. The Survey was launched on August 12, 2020 and closed on September 28, 2020. There was an English and Spanish version of the survey. A total of 228 participants created 530 comments / suggestions on the map of Cumberland County / FAMPO.

Potential Impacts

U-6152 and I-95 Businessalong with H192435, may strengthen the connectivity in Fayetteville. H192435, occurs within a Natural Heritage Element Occurances zone and crosses over Blounts Creek.

Additional Information - Environmental

This project is within 150 feet of:

- River(s) and Stream(s)
- River(s) and Stream(s)-NCIR
- Flood Hazard Area(s)
- Land Habitat Indicator Guild(s)
- Managed Area(s)
- National Wetlands Area(s)
- Water Supply Watershed Area(s)
- Targeted Local Watershed Area(s)
- Protected Area(s)
- National Heritage Significant Area(s)
- Waterbody(ies)

Additional Information - Title VI

This recommendation passes through one or more Census Blocks with the following characteristics:

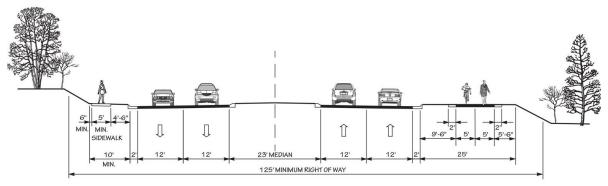
- Between 75% and 100% identify as African American
- Between 0% and 25% identify as 65+
- Between 5% and 15% identify as Asian
- Between 0% and 1% identify as Hawaiian or Pacific Islander
- Between 5% and 15% identify as Hispanic and Latino
- Between 0% and 5% identify as Over 18 w/ Limited English Proficiency (LEP) - Asian and Pacific Islander
- Between 0% and 5% identify as Over 18 w/ Limited English Proficiency (LEP) - Indo-European
- 0% identify as Over 18 w/ Limited English Proficiency (LEP) - Other
- Between 5% and 15% identify as Over 18 w/ Limited English Proficiency (LEP) - Spanish

Typical Section Options:

None

TYPICAL SECTION No. 4J

4 LANE DIVIDED (23' RAISED MEDIAN) WITH CURB & GUTTER, SIDEWALKS AND SIDEPATH



POSTED SPEED 35-45 MPH

- Between 0% and 15% identify as Native American
- Between 15% and 25% identify as Below Poverty Line
- Between 5% and 10% identify as Some Other Race
- Between 5% and 10% identify as Two of More Races
- Between 20% and 50% identify as Households with No Car